EIU - Rural School Initiative G.Y.O Director Dr. Brian Reid

Monthly Tech PD Sessions

Sept. 28, 2023 Using Digital Maps in the Classroom

Interactive Maps

Join Zoom Meeting https://eiu.zoom.us/j/99318990180?pwd=SzJ1SGdpeiN4MHpOTkZvNU5KUW5GZz09



Sign-in and Evaluation

Sign-In Form https://docs.google.com/forms/d/e/1FAlpQLSdeDjj09XDCF2nKgbHWSjVo7ZW83YMIC-kMGovDRKNVU3FKkA/viewform?usp=sf_link



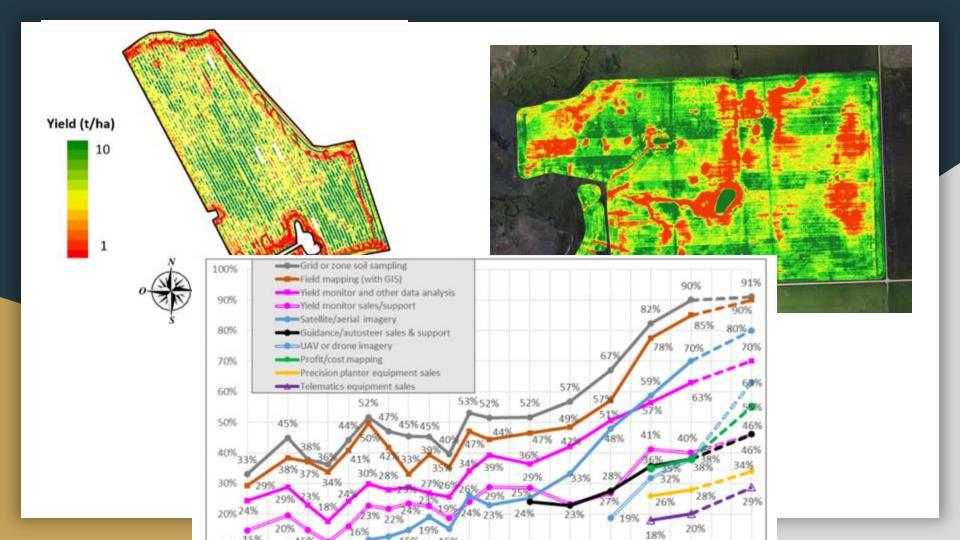
Teaching with maps means using maps to help students learn key concepts & relationships. Teaching with maps enables students to think spatially in various contexts. Activities can be integrated into any content area because maps present information about the world in a simple, visual way. They can teach by showing sizes, shapes and relationships. Adding GIS layers allows maps to become interactive, allowing free exploration of geographic space or guiding students through a temporal sequence of

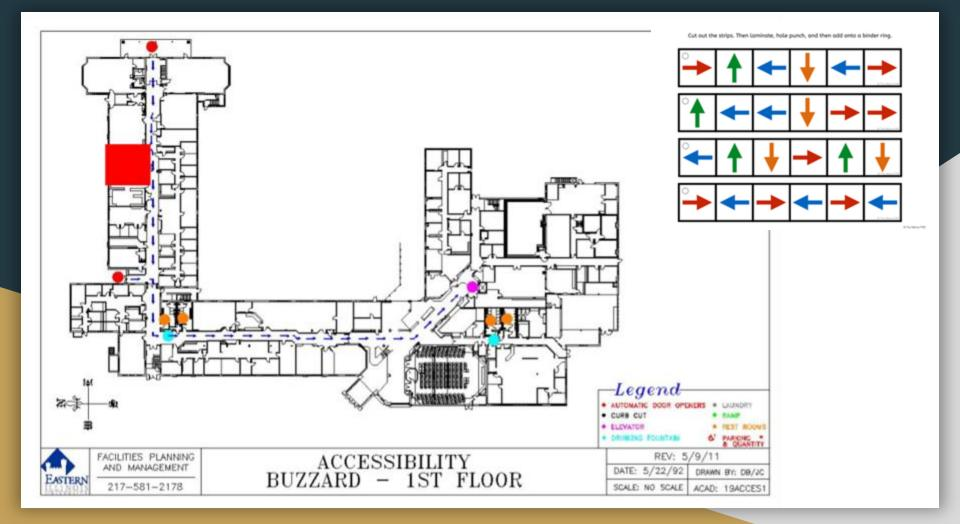
information for understanding.

Vikings 1021


Columbus 1492 (Oct 12)



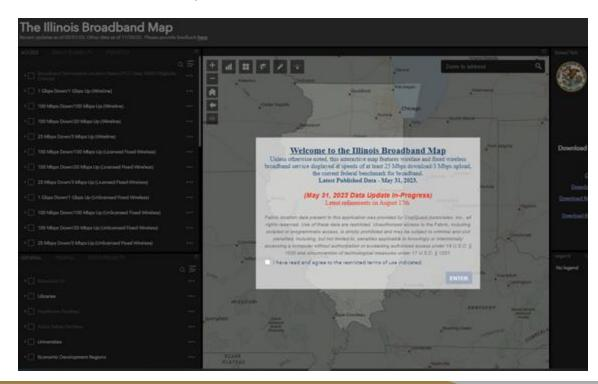




Vertical Assets



Illinois Broadband Maps



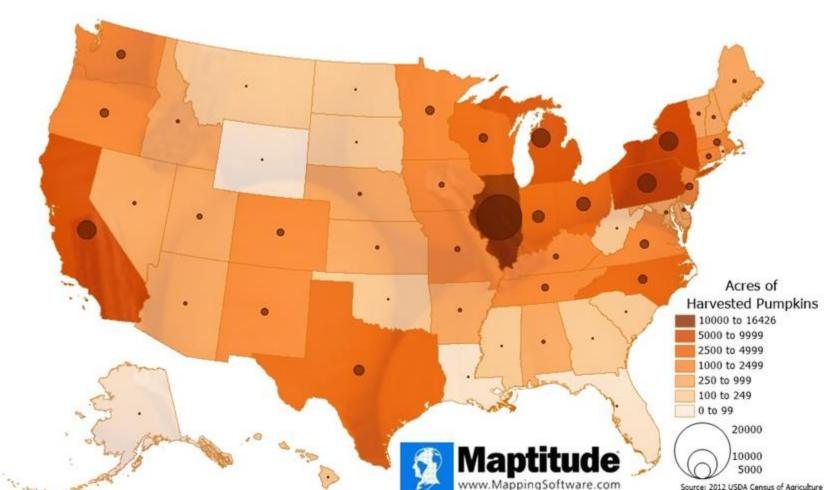
EIU Campus Tree Map



NASA Eclipse Map 2023



Maptitude Featured Map Infographic: Pumpkin Harvest by State



Pumpkins and Personal "My Maps"

Farm Fun Pumpkin Patch

https://funfarmpumpkinpatch.com/interactive-map/

Esri - ArcGIS - Thanksgiving Harvest

https://storymaps.arcgis.com/stories/d33a1386d15d4fce82462e3db8686549

Google My Map

https://www.google.com/maps/d/edit?mid=19NitfCIVcn2ESAeuKpMm8vQAh855We3F&usp=s


haring

Monarch Migration 2023

Journey North

Citizen Science Map

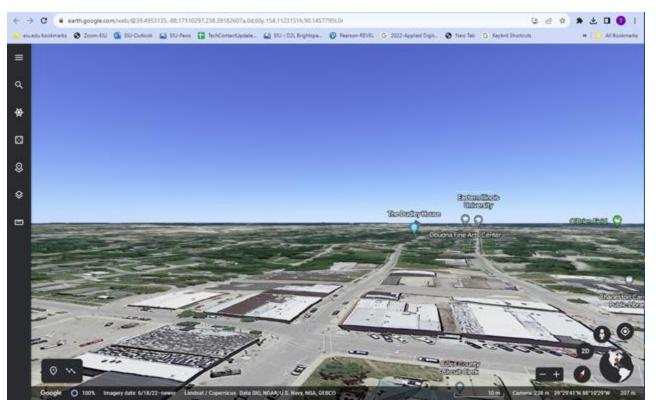





Monarch migration in progress. Sept 26 Layover at the Sullivan farm. Those in the Edgar, Douglas, Clark, Coles county area only will have a day or two before they've all moved through for this year.



Google Earth & Google Maps



Where am I?



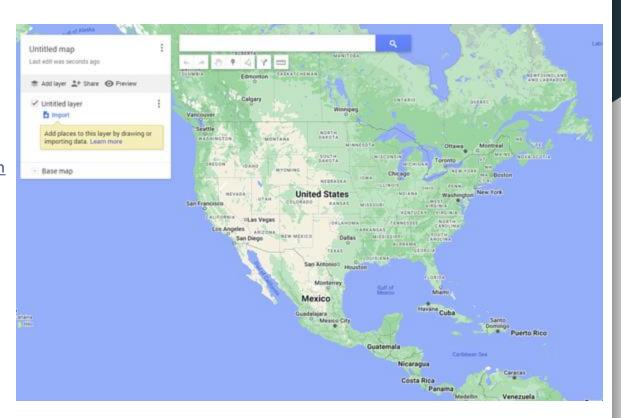
Map

Build a Map

Google My Maps

(part of Google Workspace/Docs

ESRI - ArcGis has an Education Program



Matson Slave Trial

Matson v. Ashmore et al. for the use of Bryant - 1947

Robert Matson purchased land in Coles County, Illinois in 1836. Matson skirted the state laws that banned slavery by bringing slaves for only a year, returning them to Kentucky, and then replacing them with new slaves. Matson emancipated one of his slaves, Anthony Bryant, who acted as

Local abolitionists, Hiram Rutherford and Gideon Ashmore

Questions/Discussion/Ideas



Questions - Evaluation - Wrap up

https://docs.google.com/forms/d/e/1FAlpQLSdeDjjO9XDCF2nKgbHWSjVo7ZW83YMIC-kMGovDRKNVU3FKkA/viewform?usp=sf_link

Certificate - Proof of Attendance OR CPDH Hour

